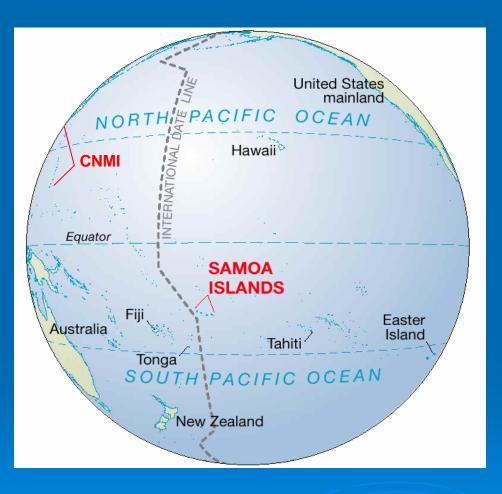
Mapping Pacific Island Coral Reef Ecosystems with Multibeam and Optical Surveys

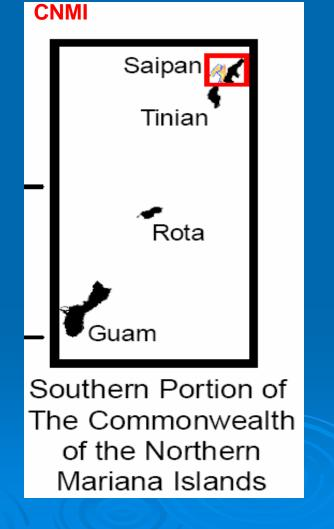
Introducing the Benthic Terrain Modeler to Automate Terrain Classification



Joint Institute for Marine and Atmospheric Research, University of Hawaii, Contractors to NOAA Pacific Islands Fisheries Science Center

The Commonwealth of the Northern Marianna Islands (CNMI)





GOALS

U.S. Navy Environmental Assessment for new anchorage sites

NOAA's Coral Reef Task Force (CRTF) Goal: Map and characterize coral reef ecosystems in the U.S. and flag territories by 2009

NOAA's Coral Reef Ecosystem Division's Goal: To achieve the CRTF goal around the Hawaiian Islands and the U.S. flag territories in the South and West Pacific.



Original Data collected in 2003 - 2004:

- Multibeam Bathymetry
- Backscatter Imagery*
- Towed Video Observations*

* Not used in BTM algorithms

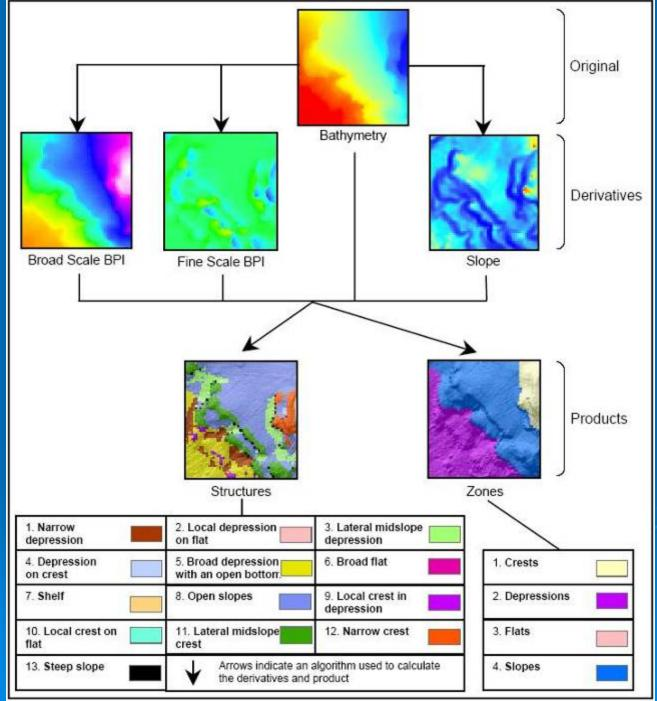
Derived Data Sets from Multibeam Bathymetry:

- Fine Scale Bathymetric Position Index (BPI)
- Broad Scale BPI
- Slope

Benthic Terrain Modeler (BTM) Products:

- BPI Zones
- BPI Structures
- Rugosity

BPI Zone and Structure Classification Flowchart



Bathymetric Position Index


bpi<scalefactor> = int((bathy - focalmean(bathy, annulus, irad, orad)) + .5)

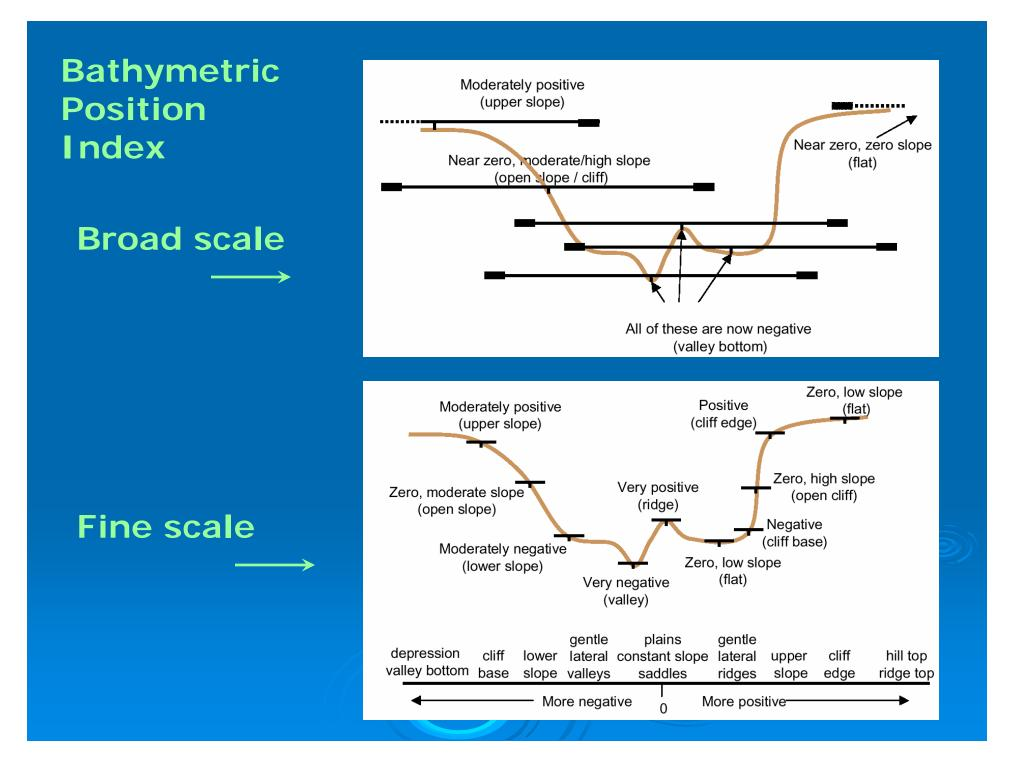
Algorithm compares each cell's elevation to the mean elevation of the surrounding cells in an annulus or ring.

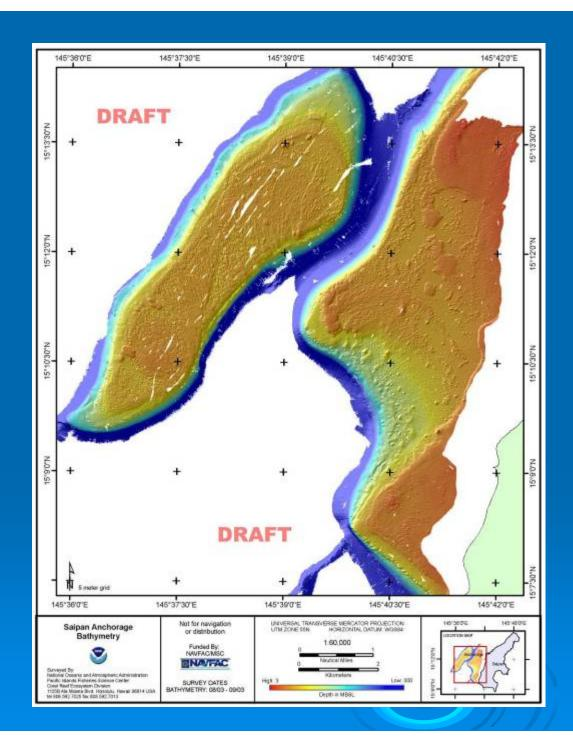
resolution = 3 m irad = 2 orad = 4 scalefactor =

resolution x orad = 12

- Negative bpi = depression
- Positive bpi = crest
- Zero bpi = constant slope or flat








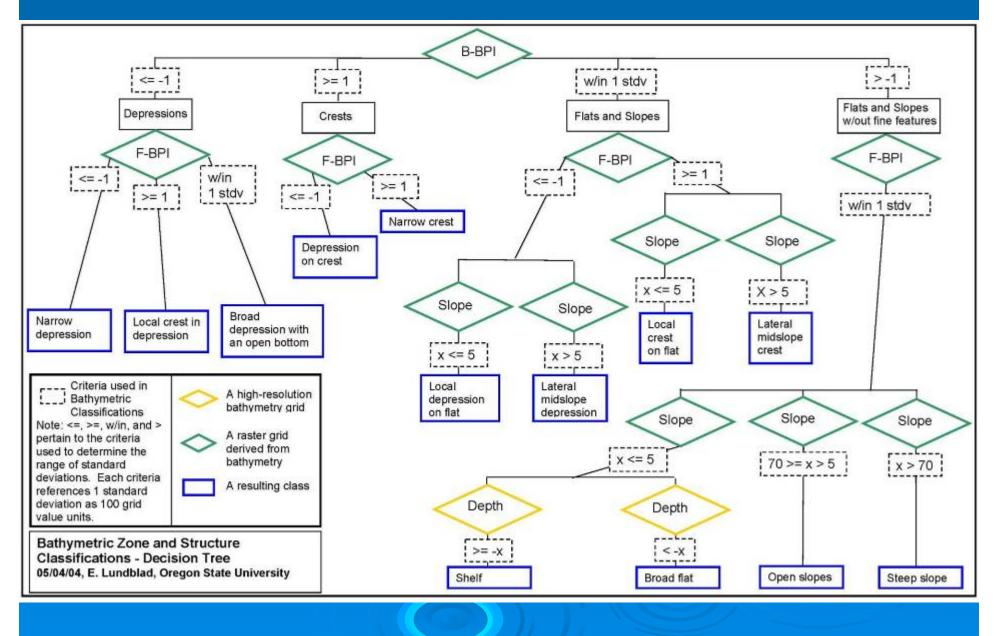
Saipan Anchorage Multibeam Bathymetry

Towed Video surveys in Saipan Anchorage

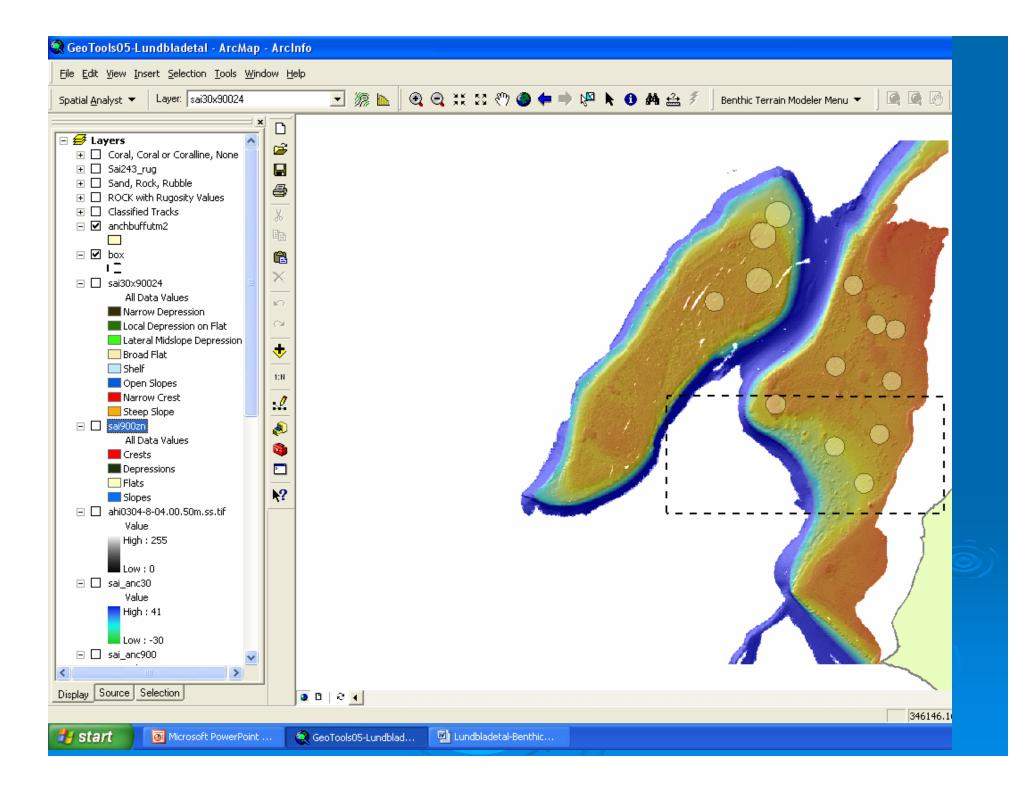


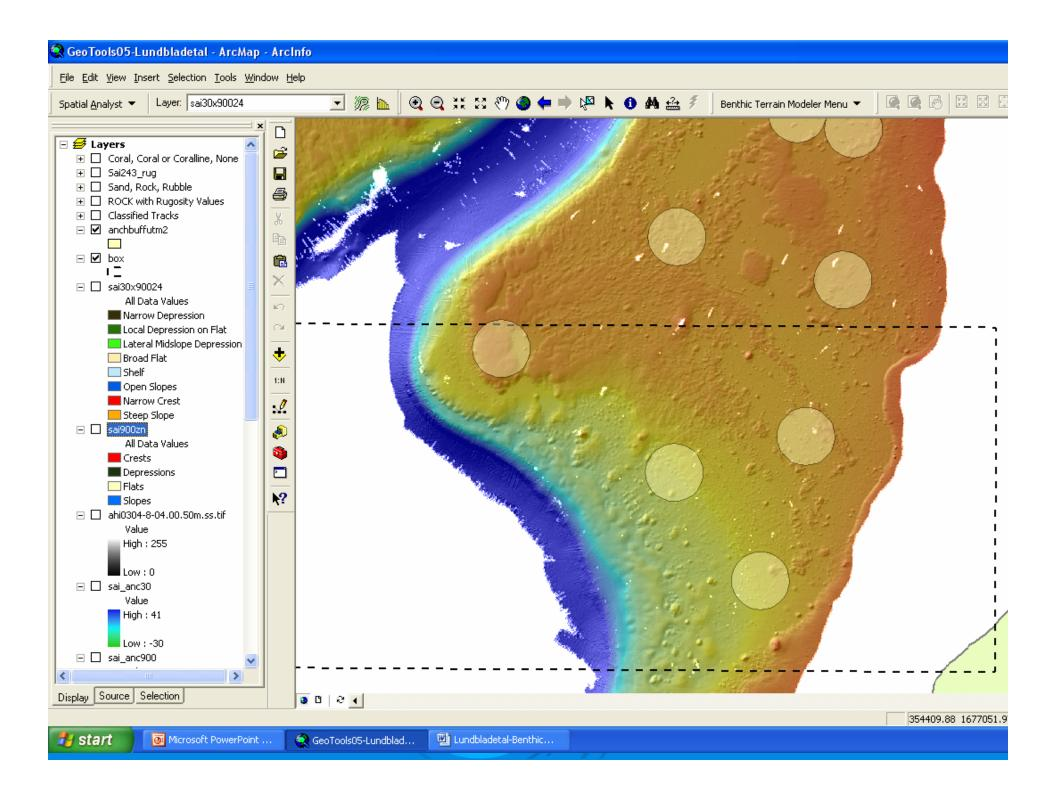


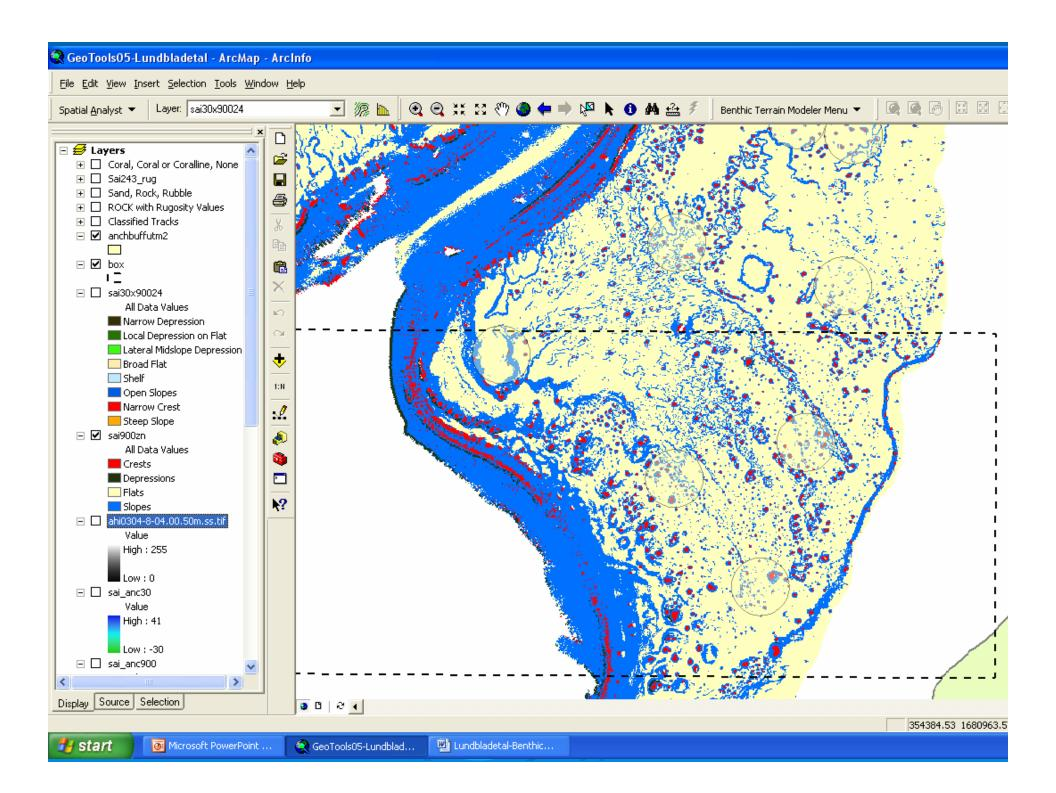
Classification Decision Tree



ArcMap Demo: Screen Grabs below

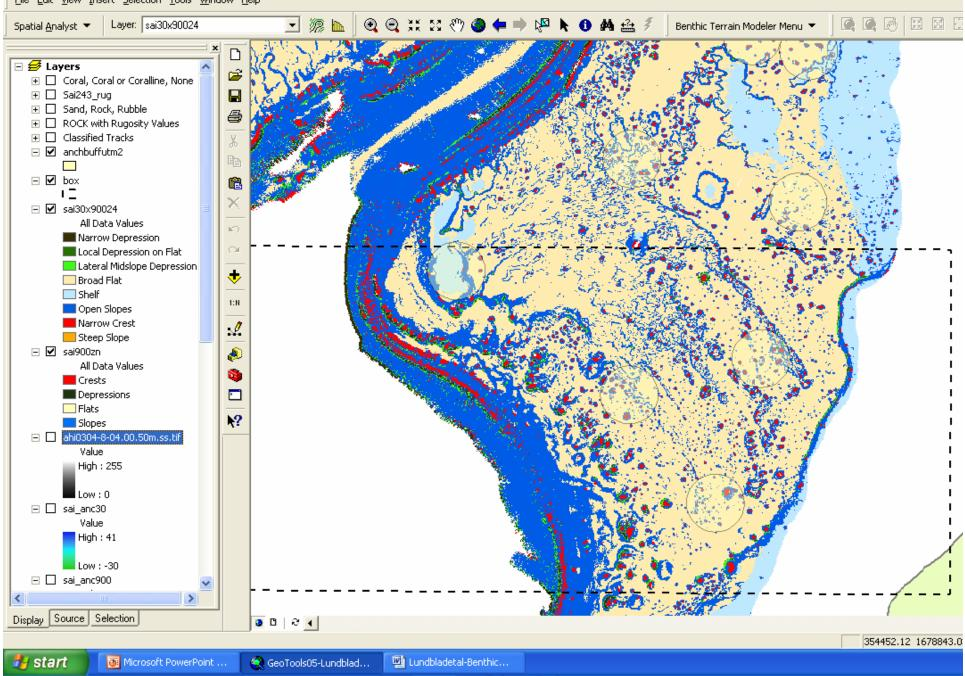


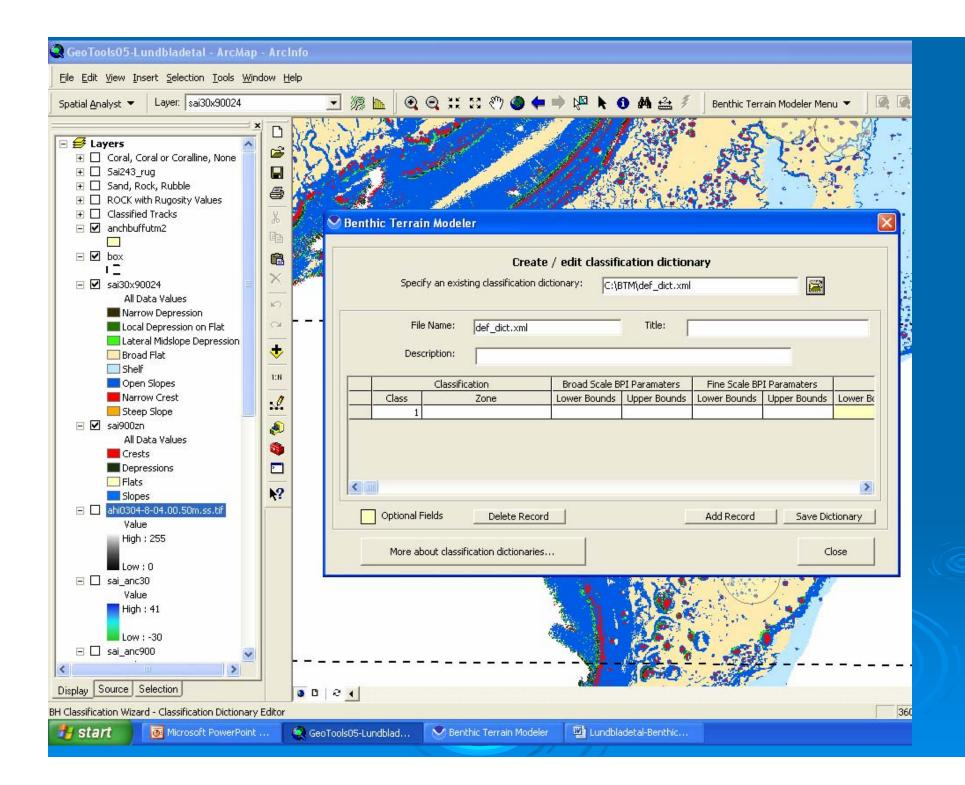


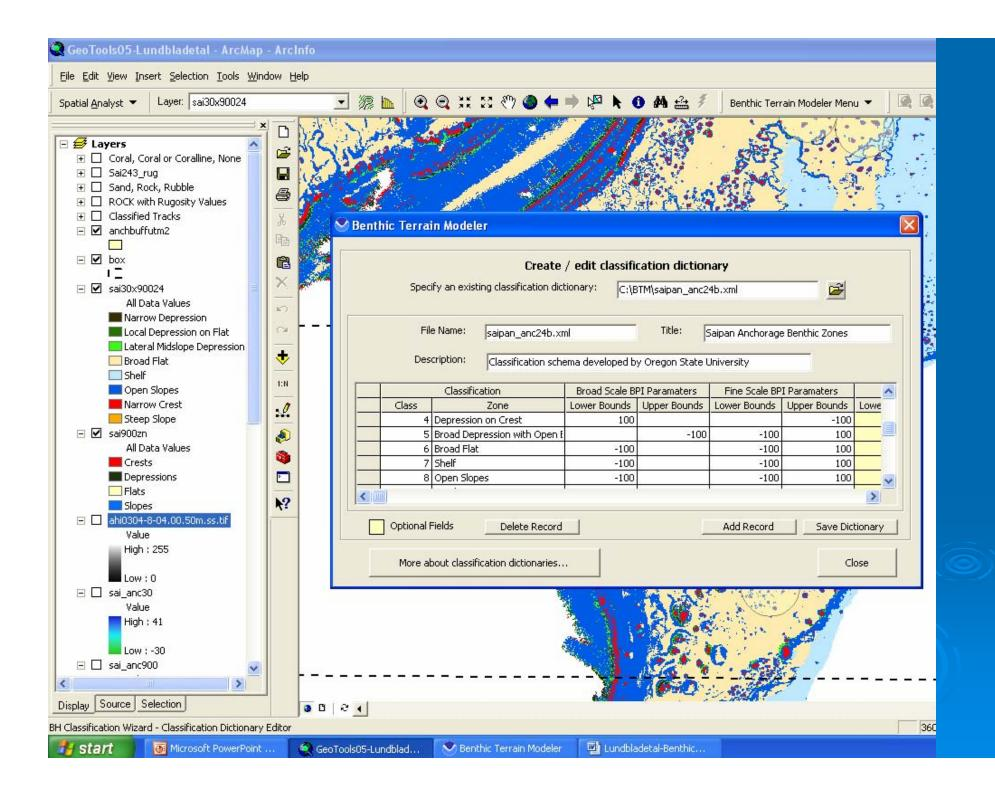


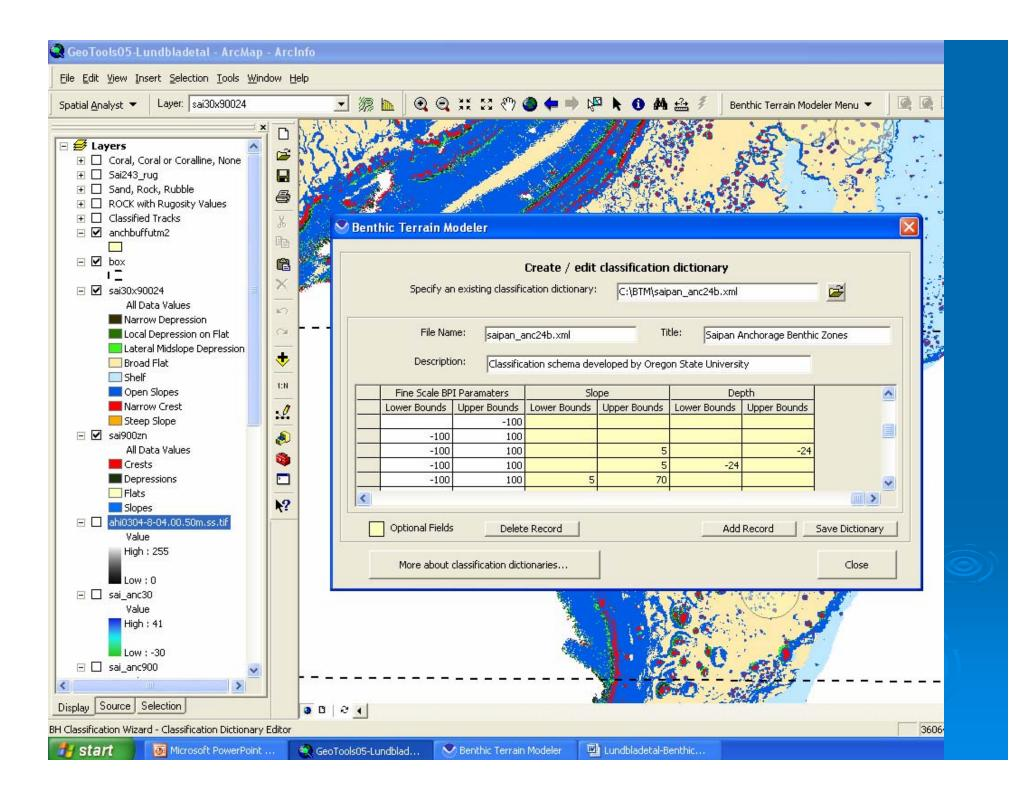
😪 GeoTools05-Lundbladetal - ArcMap - ArcInfo

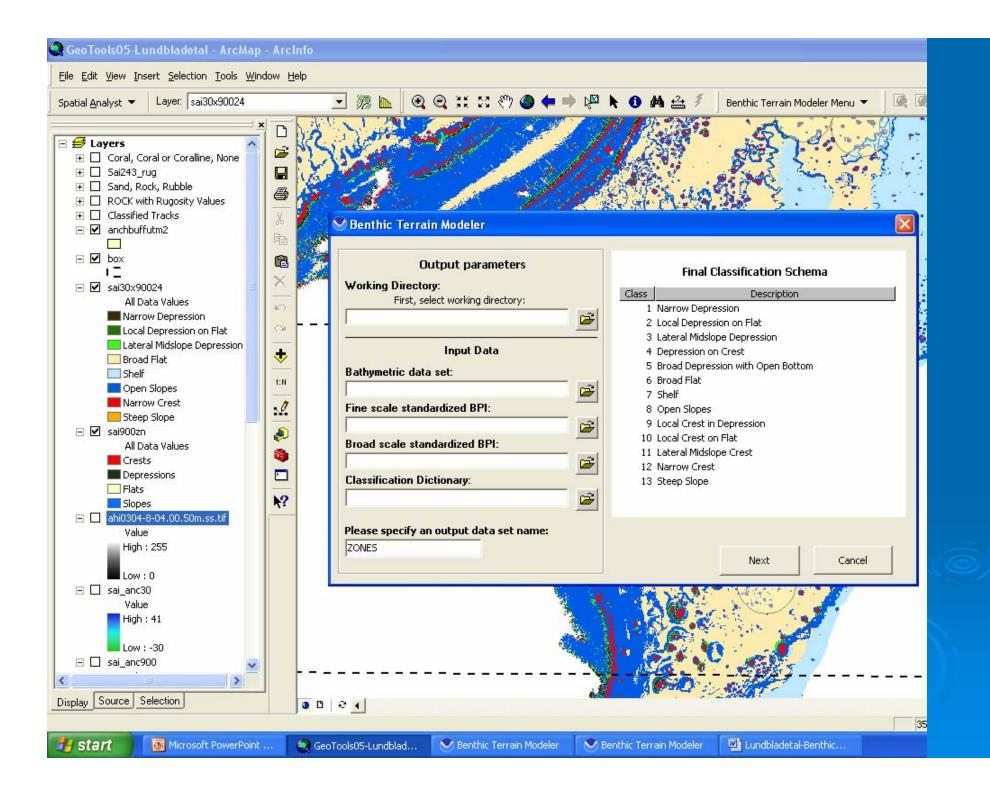
<u>File E</u>dit <u>V</u>iew Insert <u>S</u>election <u>T</u>ools <u>W</u>indow <u>H</u>elp

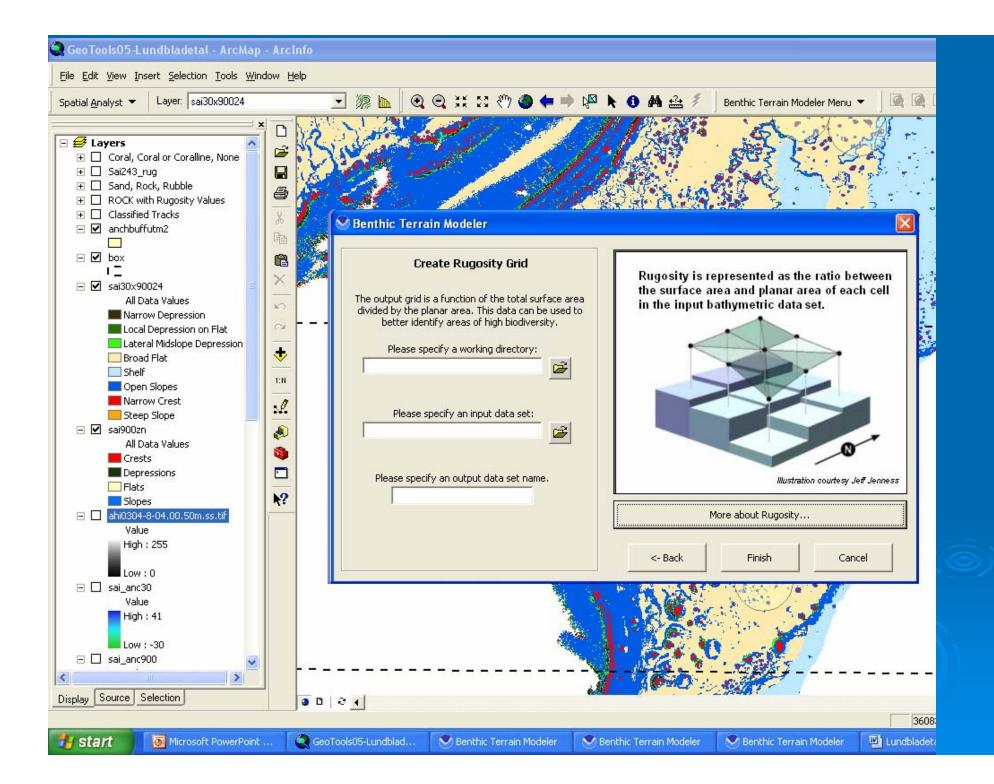


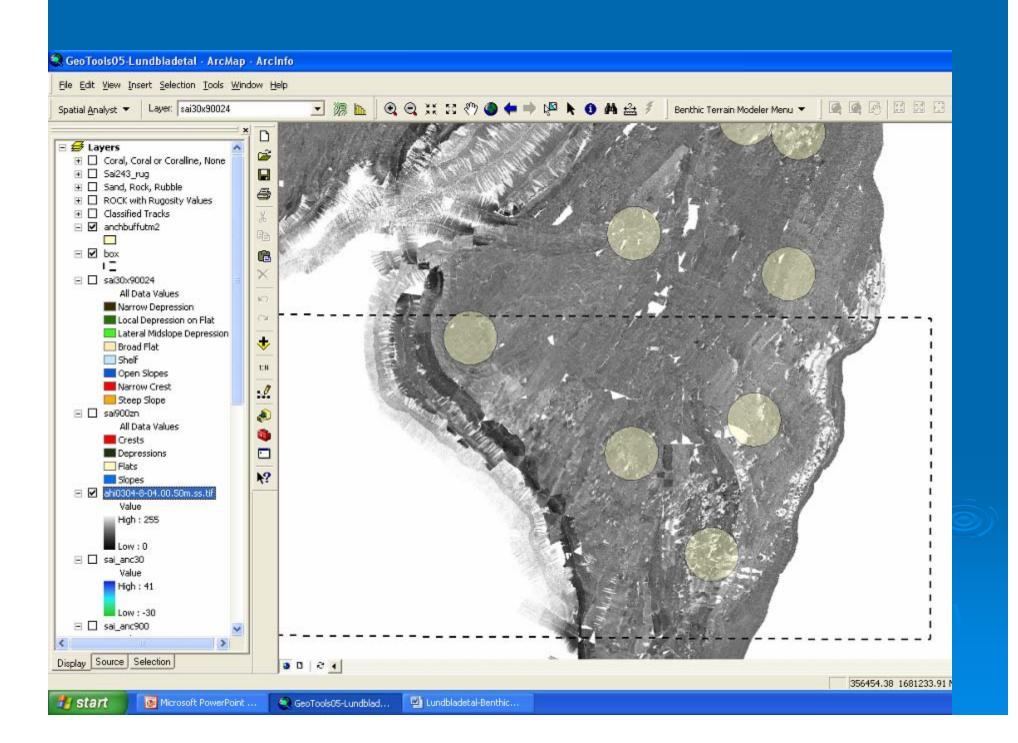






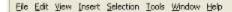


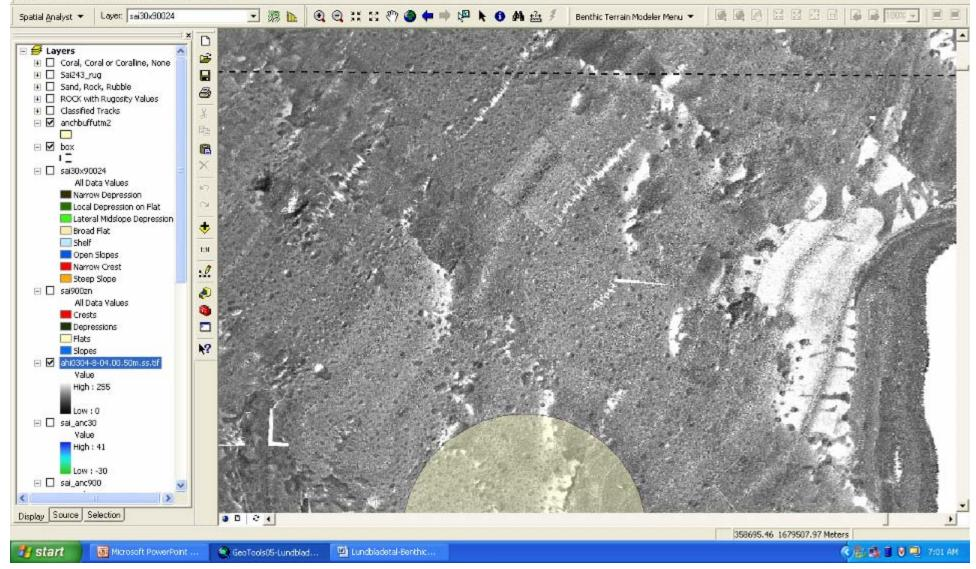




😪 GeoTools05-Lundbladetal - ArcMap - Arcinfo

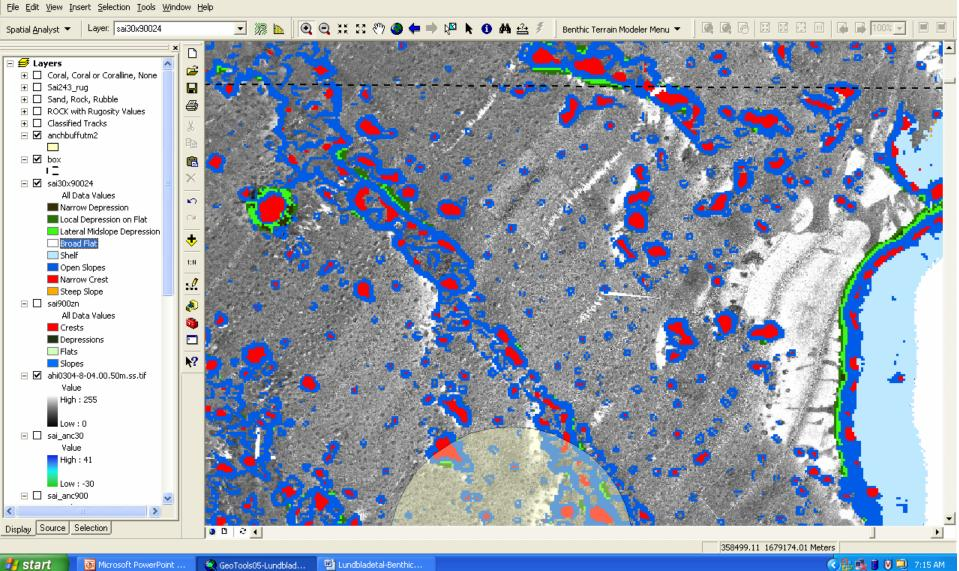
- 2 🛛





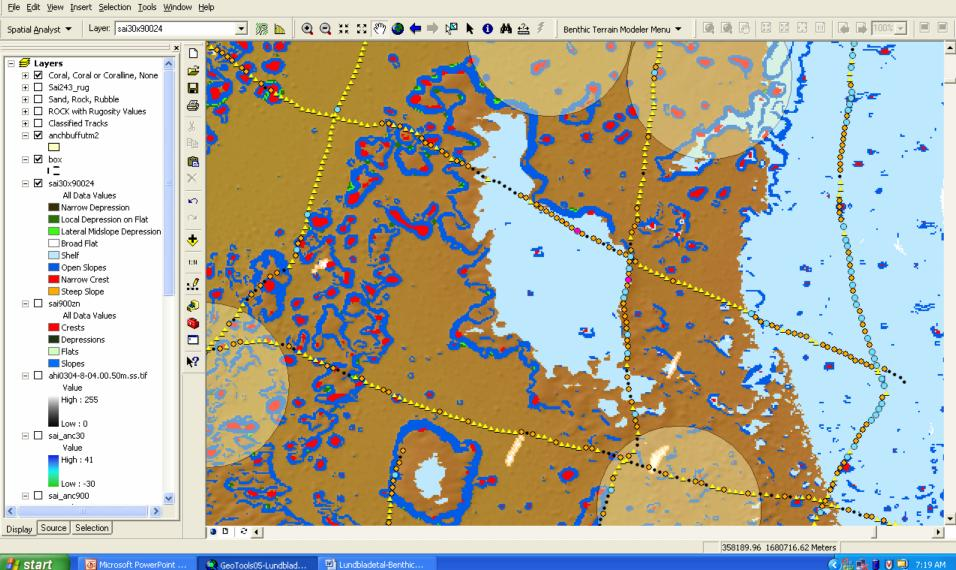
GeoTools05-Lundbladetal - ArcMap - ArcInfo

_ @ X



🔇 🚼 🕵 🛢 🛛 🔍 7:15 AM

🞗 GeoTools05-Lundbladetal - ArcMap - ArcInfo

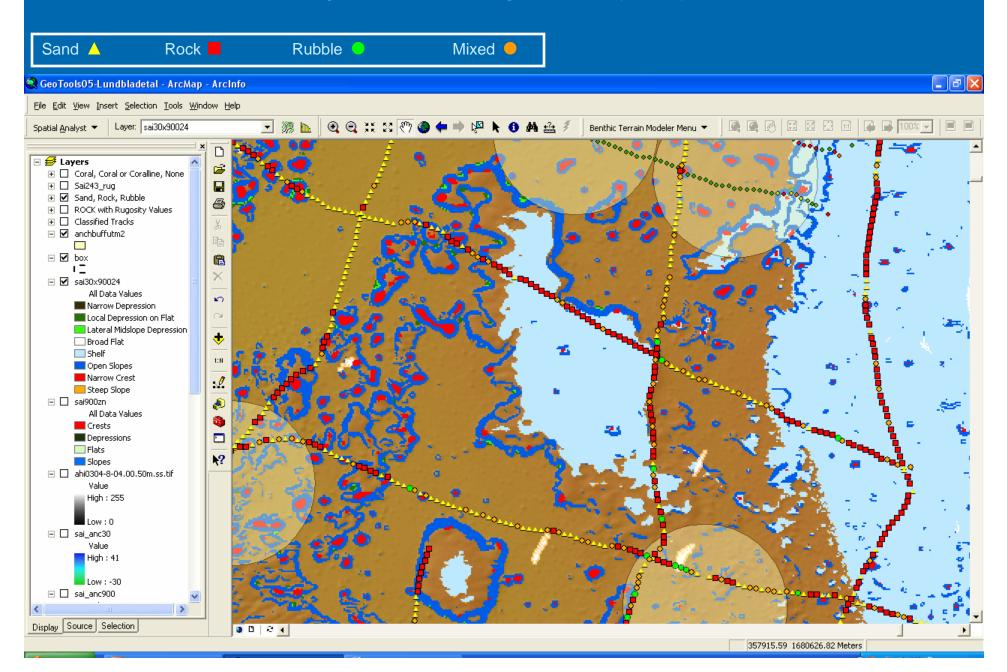


🛃 start Microsoft PowerPoint ...

📿 GeoTools05-Lundblad...

🔇 🏪 🛃 🛢 💟 🔍 7:19 AM

GeoTools '05 – ArcGIS for Saipan Anchorage Groundtruthing and Bathymetry Position Index Zones



Acknowledgements

This research was supported by NOAA Coastal Services Center (CSC) Special Projects for the Pacific Islands Initiative, Grant #NA03NOS4730033 to D. Wright and additional NOAA support to D. Naar.

We acknowledge the logistical and financial support from Marine Sanctuary Director, Nancy Daschbach, as well as the warm hospitality provided by the local villages adjacent to Fagatele Bay and Vatia Bay.

Others that were instrumental in this project are Will White (formerly of Department of Marine and Wildlife Resources), Peter Craig (National Park of American Samoa (NPAS)), Allison Graves (formerly of NPAS), Curt Whitmire (NOAA Northwest Fisheries Science Center), Anita Grunder (Oregon State University), Joshua Murphy and Lori Cary-Kothera (CSC), Jeff Jenness (Jenness Enterprises), and Pat Iampietro (California State University, Monterey Bay), Will Smith (Hawaii Institute of Marine Biology), Deidre Sullivan (Monterey Bay Peninsula Community College), Miles Anderson (Analytical Laboratories of Hawaii).