

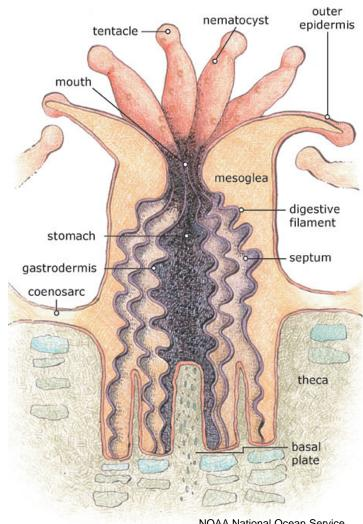
Introduction to Guam's coral reefs

- 108 km² (42 mi²) of shallow reef area within 0-3 miles; 110 km² between 3-200 miles
- Several different types of reefs on Guam: fringing reefs, barrier reefs, patch reefs, submerged reefs, offshore banks
- Over 5100 marine species; over 350 species of coral, > 1000 reef-associated fish species
- Possesses one of the most species-rich marine ecosystems of any U.S. jurisdiction

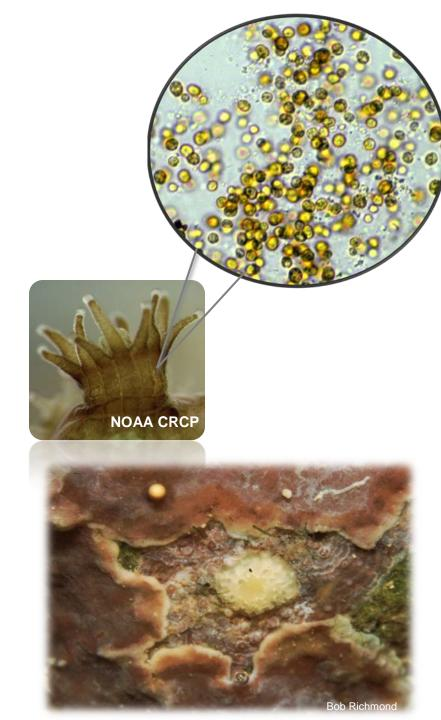


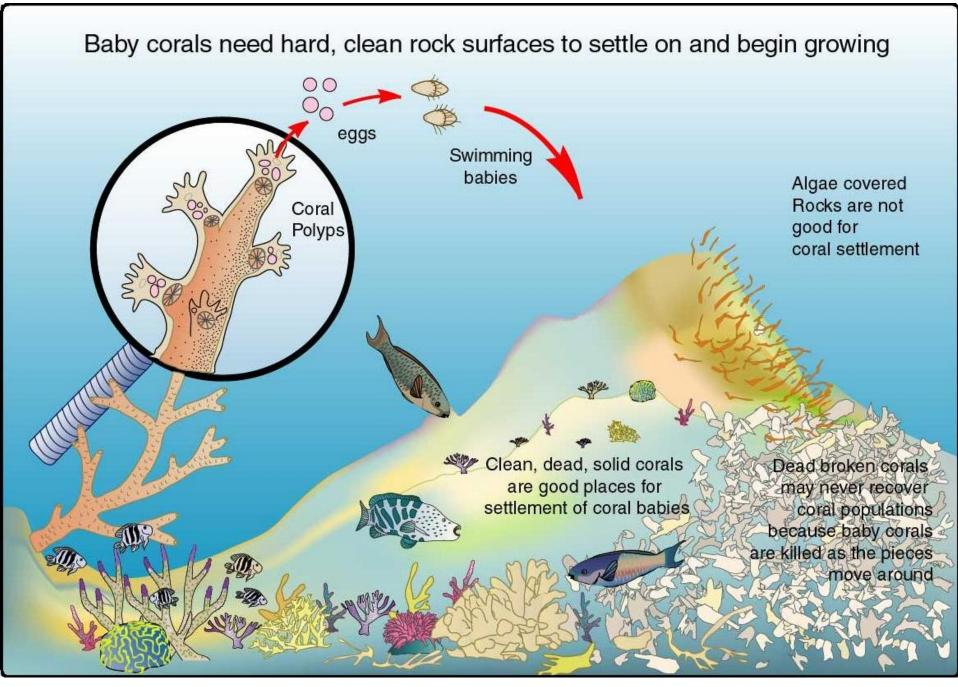
Quickbird satellite imagery provided by DigitalGlobe

What is a Coral?












Sensitive to Temperature



Coral Bleaching







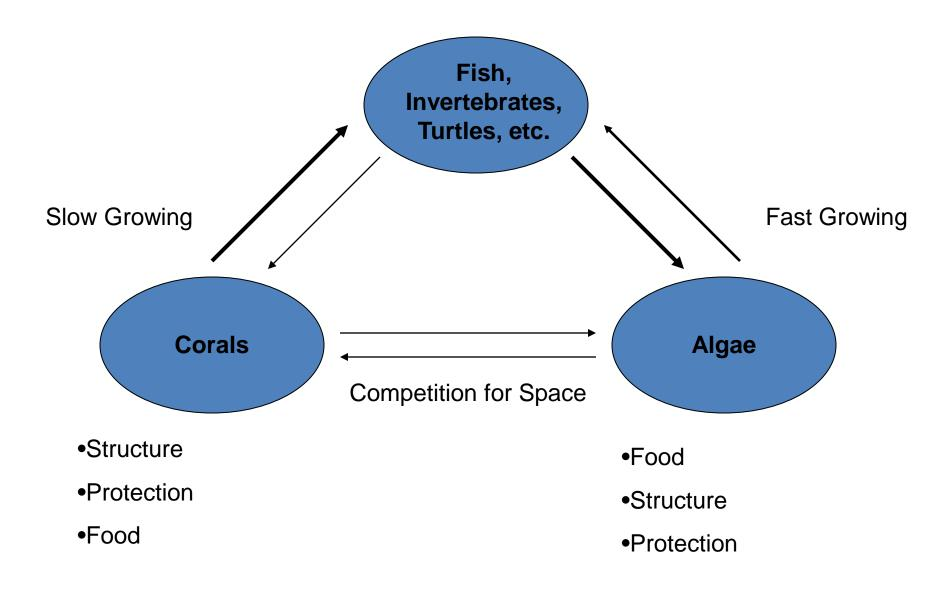








Simplified View of a Reef



Corals and Algae in a Reef Without Herbivores....





Corals and Algae in a Reef Without Herbivores....

















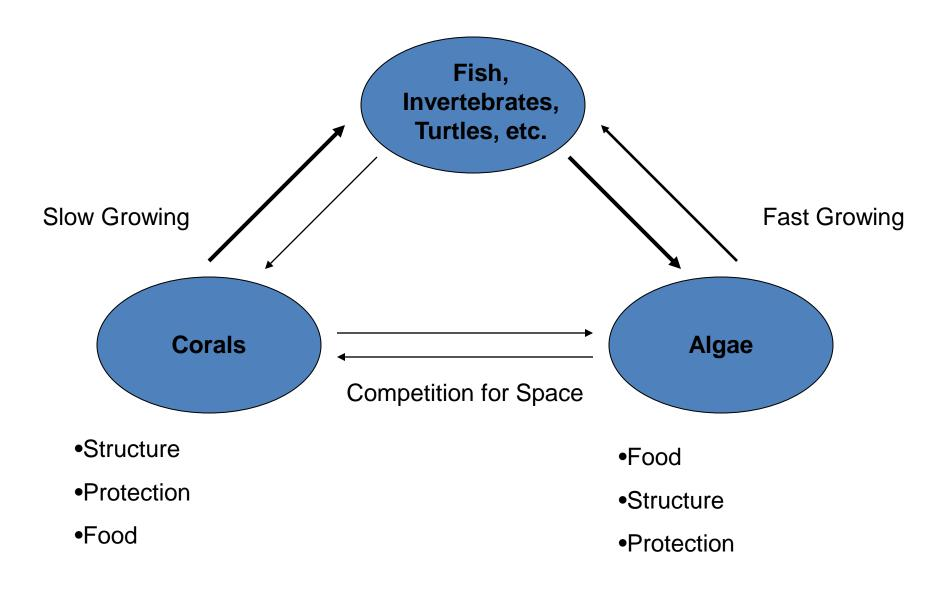
Fish Jobs



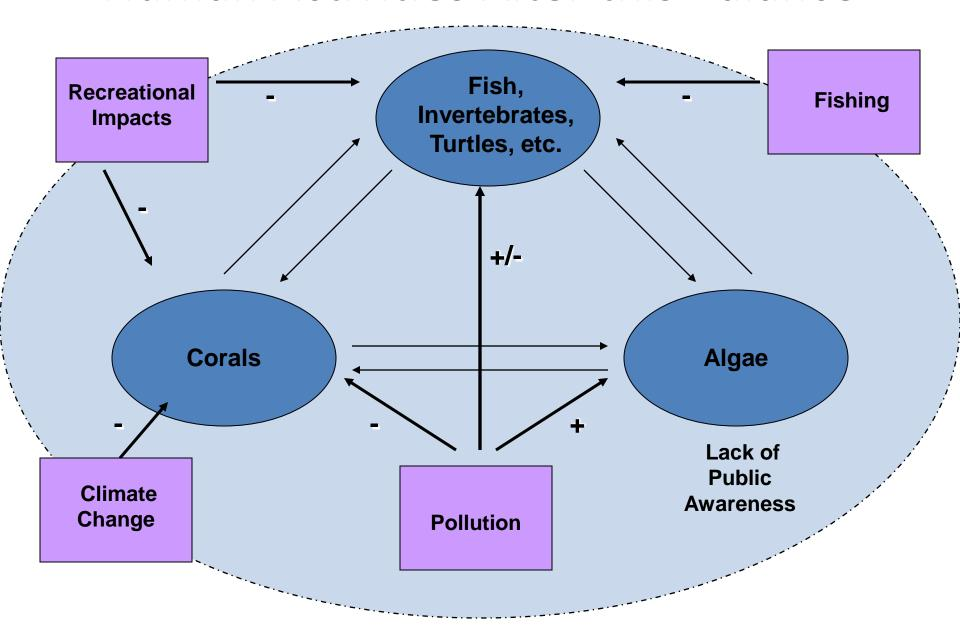


Photos: Guamreeflife.com

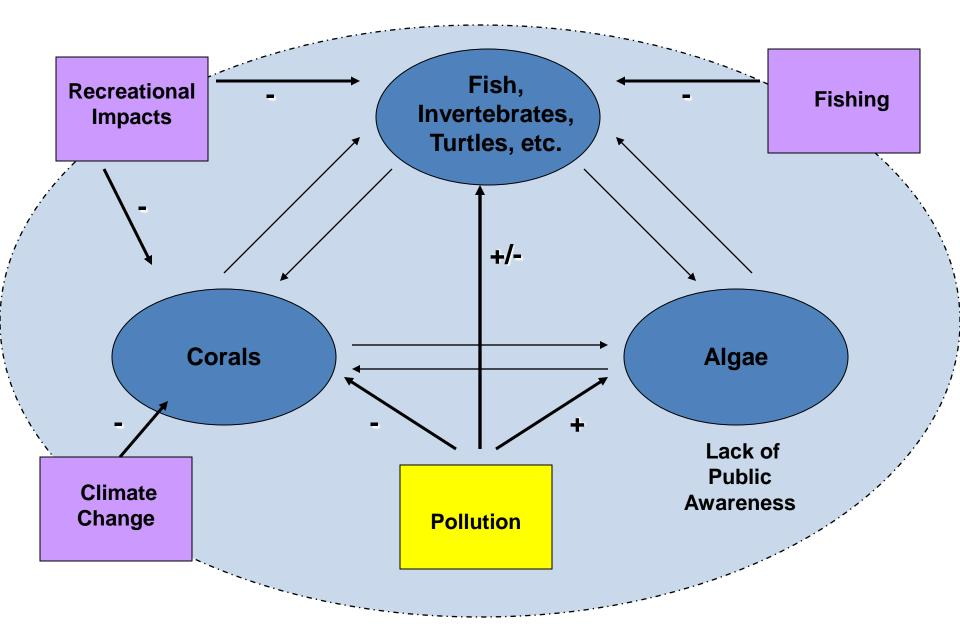
What's missing?



Human Activities Alter this Balance



Human Activities Alter this Balance



Ridge to Reef Approach





Manell Watershed







Rain Gardens



Tree Planting

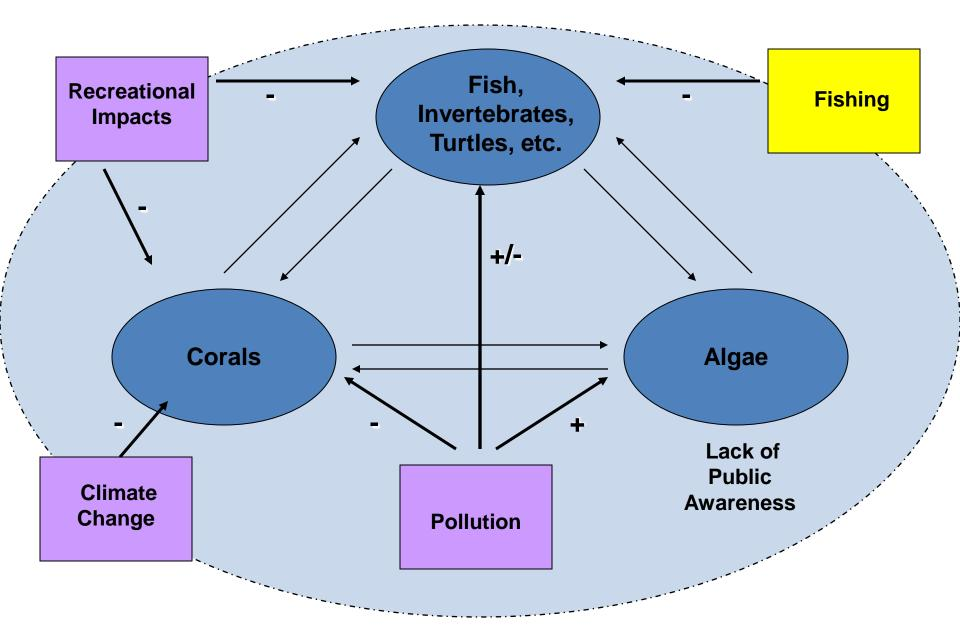




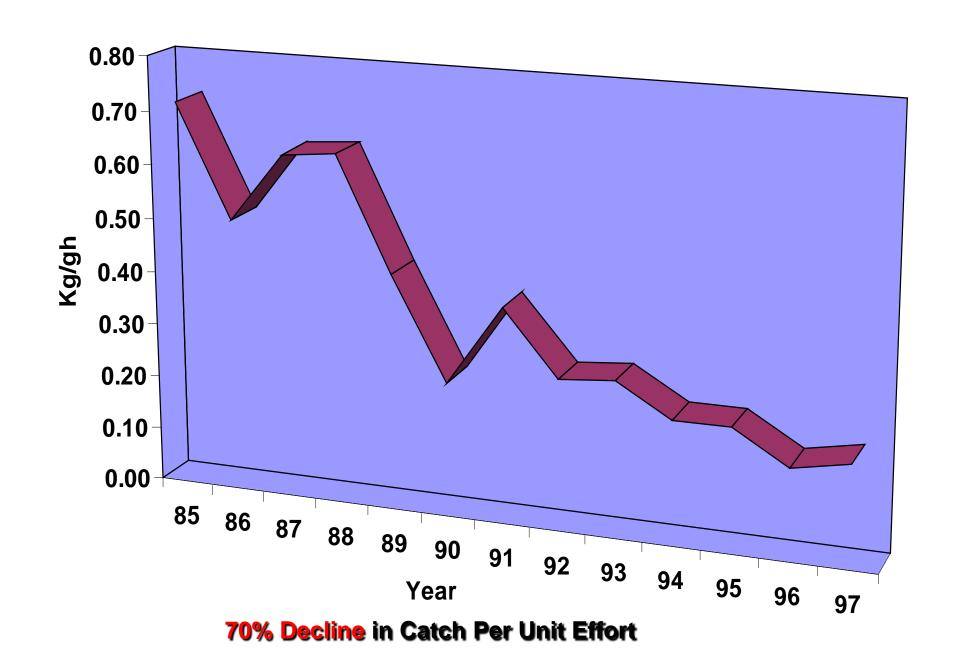




Human Activities Alter this Balance










PATI POINT



TUMON BAY




SASA BAY



PITI BOMB HOLES



ACHANG




§63116.1. Purpose of Marine Preserves

The purpose of the marine preserve is to protect, preserve, manage, and conserve aquatic life, habitat, and marine communities and ecosystems, and to ensure the health, welfare and integrity of marine resources for current and future generations by managing, regulating, restricting, or prohibiting

activities to include, but not limited to, fishing,

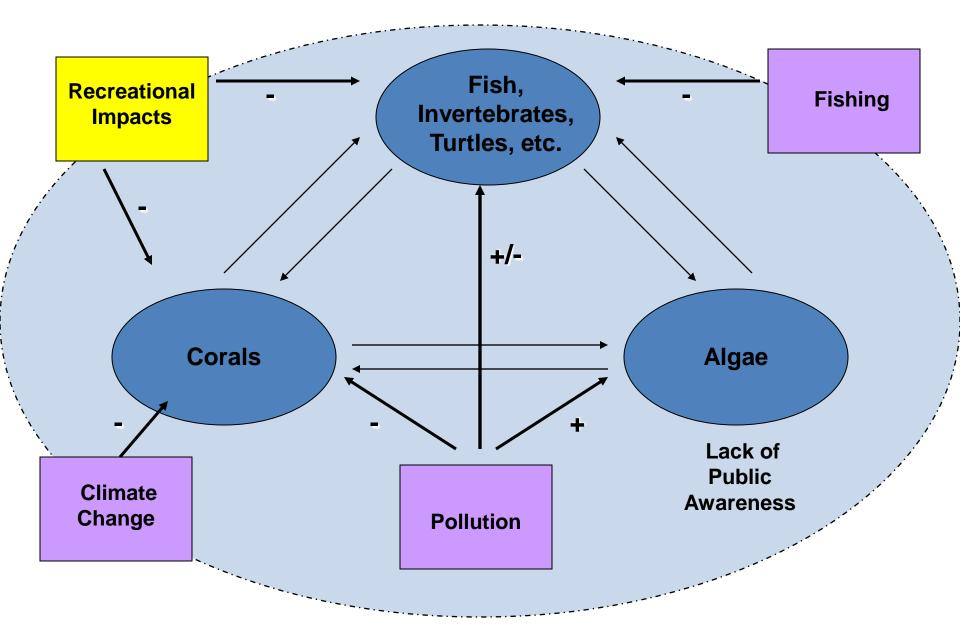
development, human uses."



Responsible Fishing

- Take what you need
- Don't leave gear behind
- Don't take fish that are too small to reproduce – let them grow and make babies

Human Activities Alter this Balance





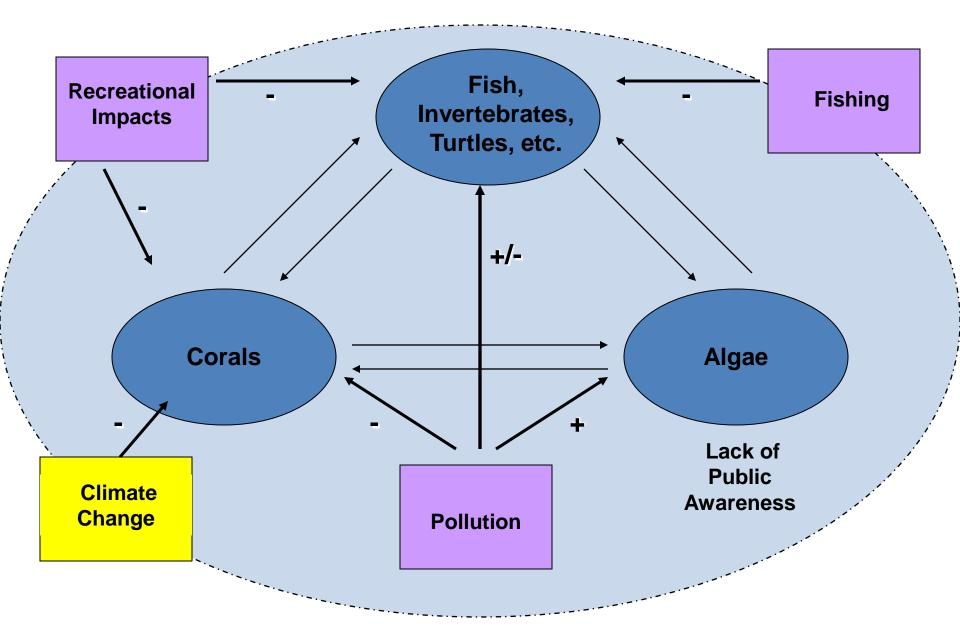
Reef Etiquette

- Take only pictures, leave only bubbles
- Watch where you step
- Leave nothing behind

Keep your distance



Human Activities Alter this Balance







A framework to improve habitat for fisheries, marine life, and coastal communities

Home

About the Habitat Blueprint

Fact Sheets

Habitat Focus Areas

Healthy Habitat Objective

Regional Habitat Initiatives

Frequently Asked Questions

Habitat Blueprint Intranet (NOAA only)





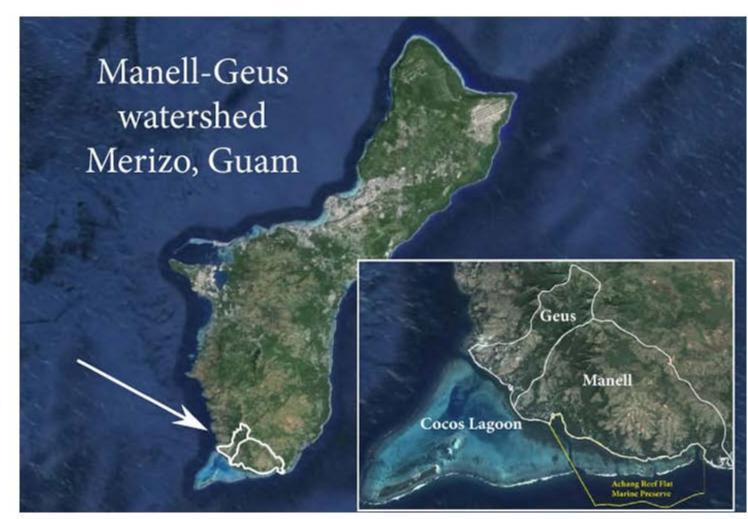




Our ocean is under threat. Join people all over the world and make a difference.

#OurOcean2014 thndr.it/1tP7rrQ

Evnand







Benthic Monitoring

Benthic Cover Survey What's on the sea bottom?

Materials

- Includes:
 - Sand
 - Algae
 - Corals
 - Rubble
 - Rock

- Transect tape
- ½ m Quadrat
- Benthic Datasheet
- Field Guide
- Clipboard & pencil
- Snorkel gear
- Camera & Housing

Procedure

- 1. Lay out 25m transect
- 2. Attach weights to both ends of transect tape
- 3. Place quadrat at **1m** on **RIGHT** side of transect tape
- Record benthic cover under each intersecting point (6 Benthic ID) on datasheet
- Move to next meter

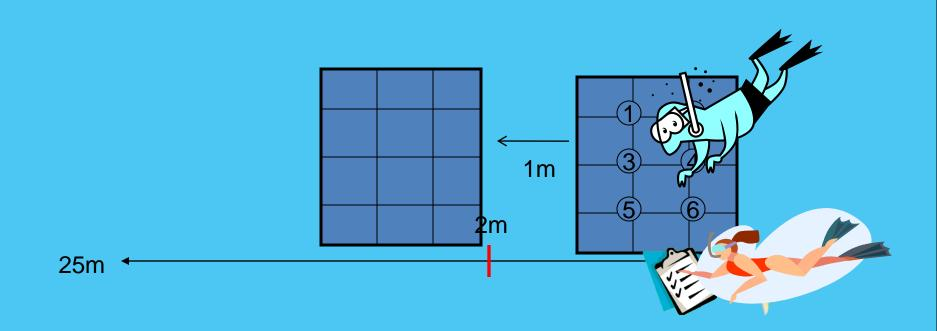
Guam Community Coral Reef Monitoring Program - Benthic Data Survey

	Observers:	Date:					Location:																			
	Benthic Cover	1	2	3	4	5	6	7	8	9	10	11	12	13	14	15	16	17	18	19	20	21	22	23	24	25
ш	Bare Rock																									
2	Rubble Sand																									
I BC	Sand																									
0	Turf Algae																									
	Cyanobacteria																									

Guam Community Coral Reef Monitoring Program - Benthic Data Survey

	Obs	ervers: VT	3 M	Q.	Date		5/21	/14			Lo	cati	ion:	٨	1erí:	Z0							
	Bent	nic Cover	1	2	3	4	5	6	7	8	1	9	10	11	1	2	5	14	15	1	.6	17	18
ш[Bare	Rock																					
RAT	Rubble																						
SUBSTRATE	Sand																						
ร	Turf	Algae	#11	1111																			
	Cyan	obacteria																					
LGAE	Caul	erpa sp.									Т					T	╗			Т	\neg		
ָרַפ <u>ּ</u>	SEA GRASS:			1				1	<u> </u>		1	<u> </u>		<u> </u>						1			
		Acropora sp. Goniastrea sp.																				\Box	\blacksquare
	ALS	Leptastrea pupurea																					
	S	Pavona sp. Pocillopora sp.	-					-	_		\dashv			\dashv		_	+					\vdash	\dashv
		Porites sp.																					
		Fire Corals																					
		Soft Corals	_					-			\dashv			\dashv			+	_				\vdash	$\overline{}$
	OTHER																						
	3										\rightarrow			\dashv			+					\vdash	_
											\dashv			\dashv			+					\vdash	\dashv
																		•					

Benthic Monitoring with ½ m Quadrats








Crustose Coralline

Branching Coralline

Brown Algae












Blue Coral









Psammocora stellata

Psammocora digitata

Psammocora digitata

Soft Corals







Sinularia sp.

Sinularia sp.

Sarcophyton sp.

Lobophytum sp.









Millepora sp.

Millepora platyphyllia

Millepora sp.

Millepora platyphyllia









Heliopora coerulea

Heliopora coerulea

Heliopora coerulea

On to Macroinvertebrates!

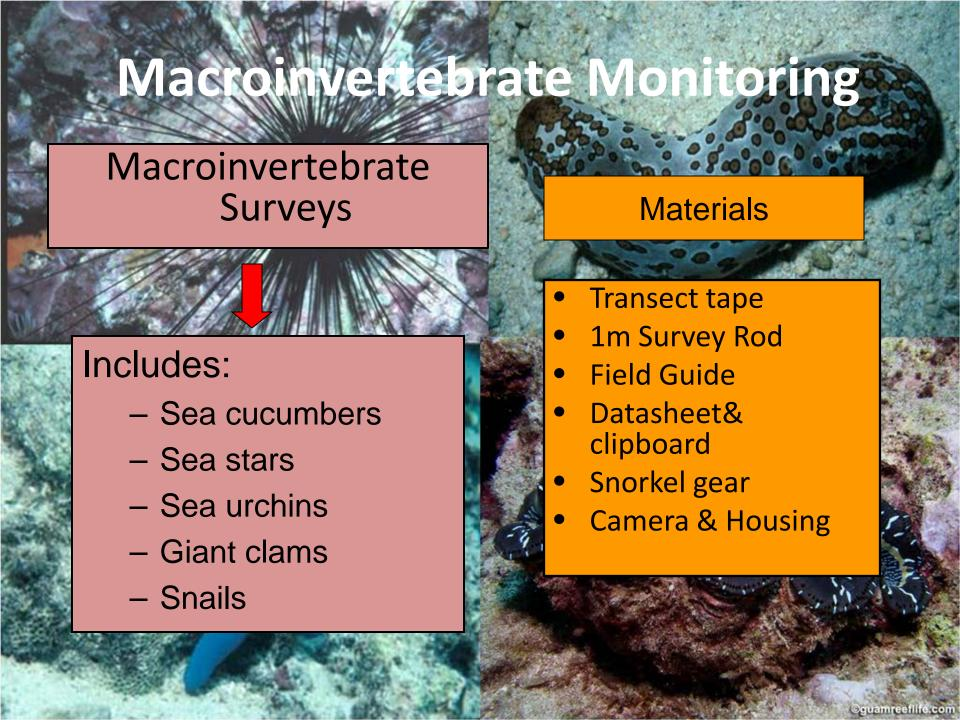
What's a macroinvertebrate?

Animal without a backbone that are large enough to see in plain view

Why are they important?

-Help maintain water quality for coral reef ecosystem

-Key indicators for reef health



Procedure

- 1. Lay out transect tape (25 meters)
- 2. Attach weights to both ends of transect tape
- 3. Start at 0 meters, swim/walk along side holding out 1m survey rod
- 4. Count macroinvertebrates in transect
 - Within 1m on either side of transect tape
- 5. Record counts on datasheet
- 6. Repeat on other side of transect tape

Observers: Date:	Guam Community Coral Reef Monitoring Program Reef Flat Quantitative Invertebrate Survey							
Site A:	Survey area for each transect is 25m long and 1m on each side							
Site B:	Site A Site B							
Holothuria atra								
Small to medium size, black								
Holothuria edulis								
Medium, black with red belly								
ш Stichopus chloronotus								
Medium, greenish black, big spikes								
Stichopus chloronotus Medium, greenish black, big spikes Stichopus horrens Small, lumpy mottled brown and tan	30.000							
Actinopyga mauritlana								
Medium, hard, brown/white, white anal teeth								
Actinopyga mauritlana Medium, hard, brown/white, white anal teeth Actinopyga echinites Medium hard, brown, with brown anal teeth								
o Bonace in argus								

		, ,	* *	·		
Obs	ervers: MØ VB	Dat	te: 6/21/14	Reef Flat Qu	antitative Inve	lonitoring Program rtebrate Survey
Site	A: Merizo			Survey area for each tra	nsect is 25m lo	ng and 1m on each side
Site				Site A		Site B
	Holothuria atra Small to medium size, bl	ack				
1	Holothuria edulis				ı	
۱ 🖳	Medium, black with red b	pelly				
间	Stichopus chloron	otus			1	
		SE	Pillow star Acanthaster planci !!!DANGER!!! Many spined, many armed seastar Trochus niloticus	-		

Topshell, Alieng
Tridacna
Giant Clam
Lambis lambis
Five finger shell
Octopus cyanea
Octopus cyanea



Actinopyga echinites



Bohadschia argus



Holothuria atra



Holothuria edulis



Holothuria leucospilota



Stichopus chloronotus.



Synapta maculata



Thelanota ananas



Diadema savignyi



Echinometra mathaei



Echinometra sp..



Echinostrephus aciculatus



Echinothrix calamaris



Echinothrix diadema



Toxopneustes pileolus



Tripneustes gratilla

Other

Stars Sea Acanthaster planci Charonia tritonis





Culcita novaguineae





















Lambis chiragra

Lambis truncata

Tectus niloticus.

Tridacna maxima










Octopus cyanea

Carpilius maculatus


Parribacus antarcticus

Stomatopod

Macroinvertebrate Belt Transects



NOTE: Animation is not to scale







In-Water Training Saturday, August 16th 10am-12pm Page Bay, Yona

Monitoring Surveys
1:00 - 3:00pm
Piti

Wear tabbies and swimwear.

Don't forget liability release form & water bottle!

Si Yu'os Ma'ase!

This program is supported through National Oceanic and Atmospheric Administration's Coral Reef Conservation Program



